

Re-evaluation of stock structure for Bering Sea/Aleutian Islands northern rockfish

Paul Spencer Alaska Fisheries Science Center

Background

- Information on high exploitation rates and targeted fishing presented to the BSAI Plan Team in September, 2015
- Plan Team requested a stock structure update for the September, 2016 meeting



Outline

- Stock structure analyses involving catch and survey data are updated
- Other stock structure analyses are summarized
- The extent of targeted fishing is examined in more detail



Summary of previous information

Physical limitations to connectivity

Deep passes in the Aleutian Islands may limit movement of northern rockfish

Genetics

An isolation by distance pattern of spatial structure has been observed. Estimates of lifetime dispersal distance are ~ 200 km (Gharrett et al. 2012).



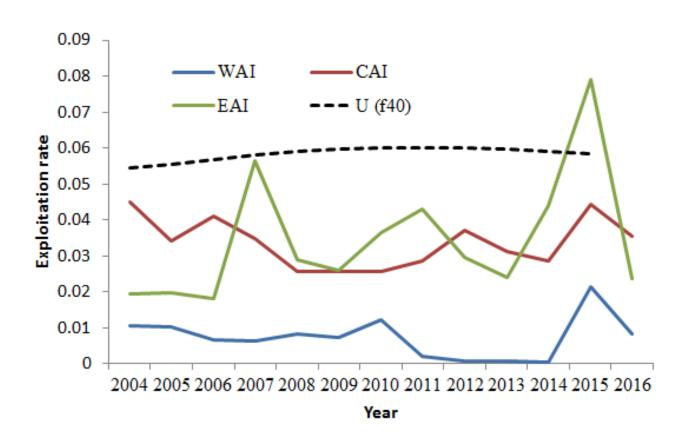
Harvest and trends

Fishing mortality relative to target reference point Ratio of BSAI-wide F to F_{abc} (estimated in 2014) from 2006 - 2015 ranged from 0.15 to 0.57.

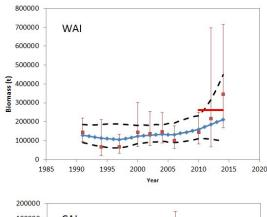


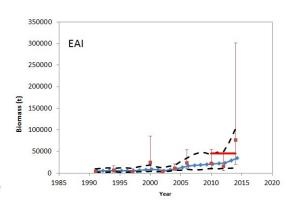
Spatial concentration of harvest

U_{F40%} – the exploitation rate associated with fishing at F40% (affected by selectivity, numbers at age, maturity, and size at age)

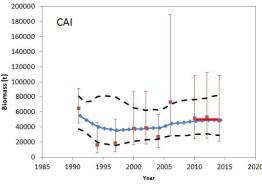


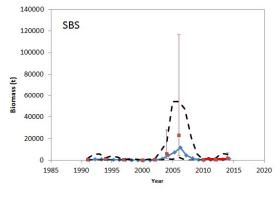


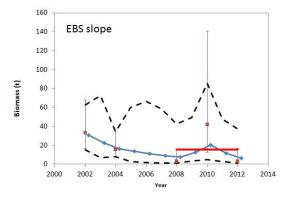




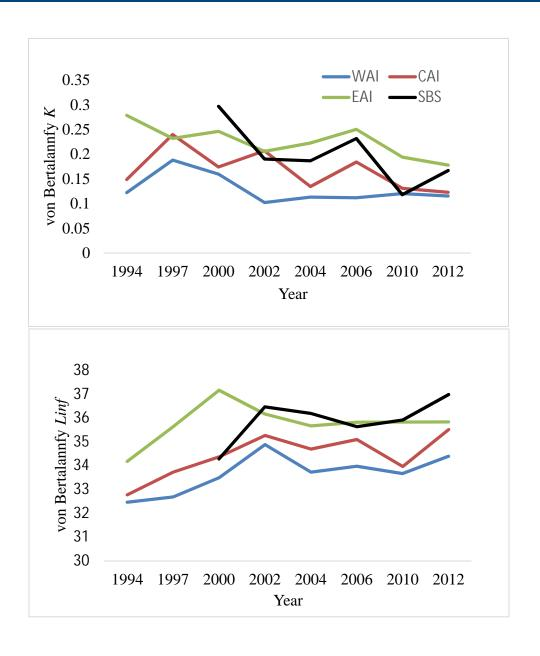
Trends in survey biomass estimates









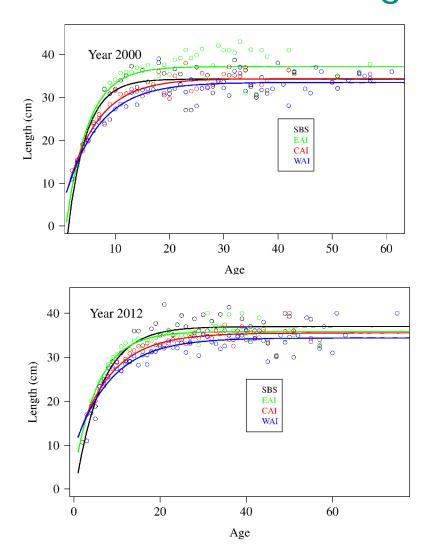


Growth

Generally, lower values of K and L_{inf} in the western Al compared to the central and eastern Al



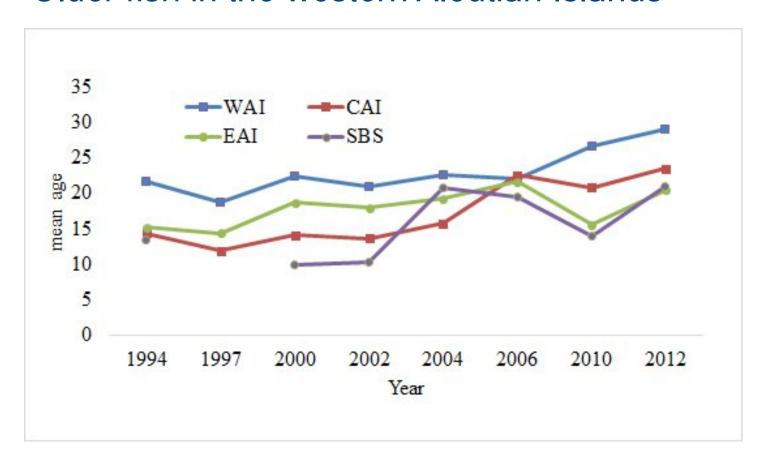
Estimated size at age





Age/size structure

Older fish in the western Aleutian Islands





Fishery and management activity

- At the 2015 Plan Team meeting, it was noted that targeted fishing was occurring in the eastern Aleutian Islands in 2015
- Directed fishing was allowed for a portion of each year since 2009
- Additional analyses indicates earlier targeting in other parts of the Aleutian Islands.

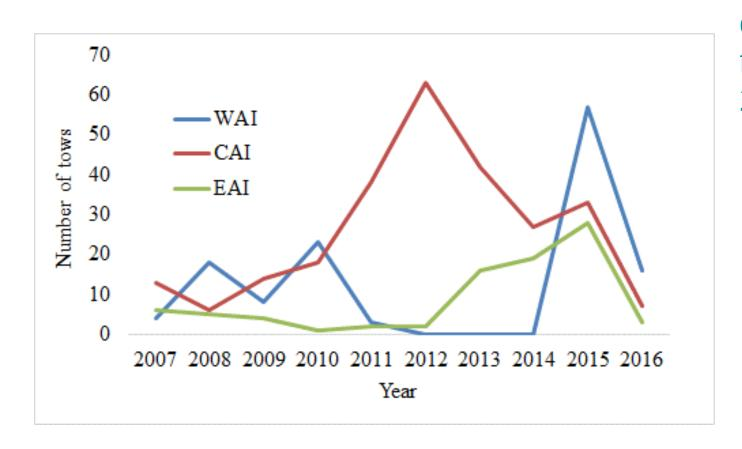


Definition of a "northern rockfish" targeted tow

- Based on fishery tows sampled by groundfish observers
- Two criteria:
 - 1) Rockfish have the highest catch of the species or species groups
 - Northern rockfish have the highest catch among the rockfish



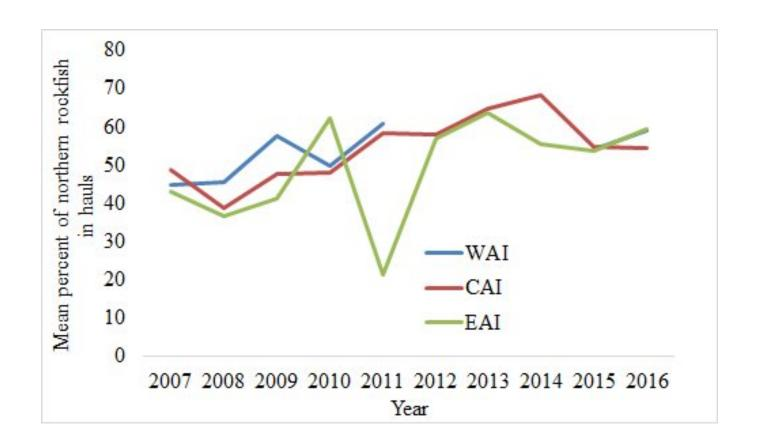
Number of northern rockfish tows



Increasing in the central Al from 2010-2012

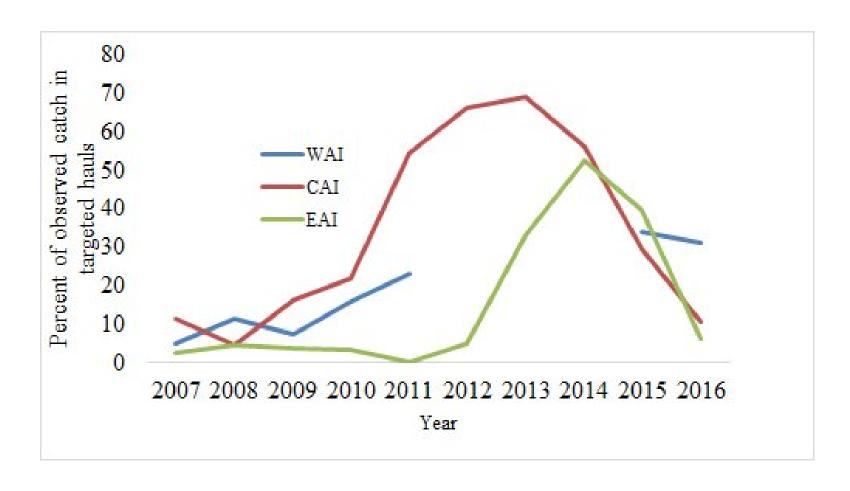


Average percent of haul catch weight composed on northern rockfish in targeted tows





Percent of yearly observed catch in targeted tows





Amount of northern rockfish catch in targeted hauls

				Mean Catch
Area	Year	Hauls	Catch (t)	Per Haul (t)
CAI	2011	38	735	19.34
CAI	2012	63	1090	17.30
CAI	2013	42	899	21.40
EAI	2014	19	521	27.44
EAI	2015	28	814	29.05



Why should we be concerned if the catch comes from targeted hauls?

- Because the interpretation of stock structure in 2012 was based on the understanding that northern rockfish would be a bycatch fishery
- Directed fishing was allowed since 2009 in order to prevent regulatory discards, with the understanding that targeting or topping off would not occur.
- If we understood in 2012 that targeting was occurring, the 'overage' in 2015 in the EAI could have been more easily anticipated and prevented.



BSAI Plan Team conclusions, Sept 2012

- Evidence of stock structure
- Splitting the ABC would not reduce mortality
- Economic losses, increased regulatory discards, and management difficulty were considered



Conclusions

- Evidence for spatial stock structure remains
- Prevention of directed fishing minimizes any conservation concern, but at a cost of restricting harvest for which there may be economic interest
- A useful comparison may be BSAI POP and Atka mackerel, in which directed fisheries were allowed while also managing the spatial distribution of harvest.

